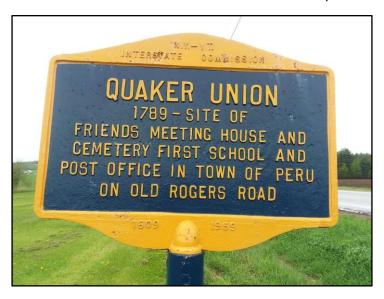
Historic Roadside Markers Town of Ausable, Clinton County, New York

1. Quaker Union

Southeast corner of Union Road and Brown Road intersection, Peru



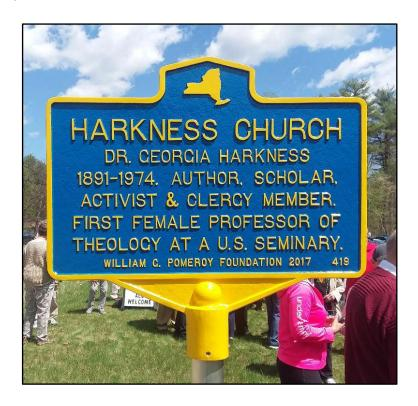
2. Keese Homestead

Northwest corner of Union Road and Harkness Road intersection, Peru



3. Harkness Church

780 Hallock Hill Road, Peru



4. Evergreen Cemetery

1804 Main Street, Keeseville



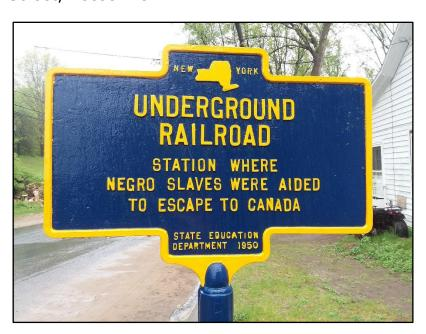
5. First Baptist Church

61 Liberty Street, Keeseville



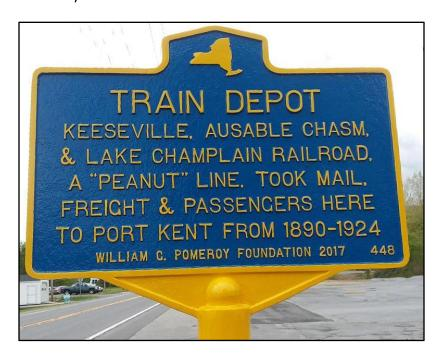
6. Underground Railroad

142 North Ausable Street, Keeseville



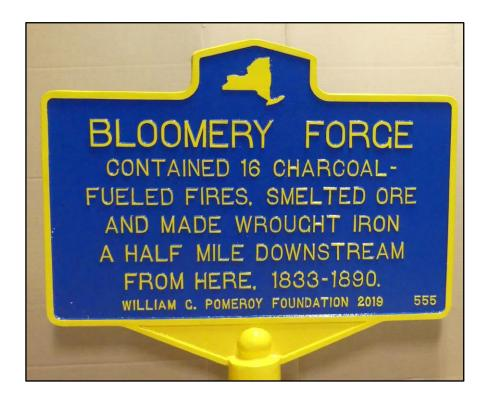
7. Train Depot

1785 North Ausable Street, Keeseville



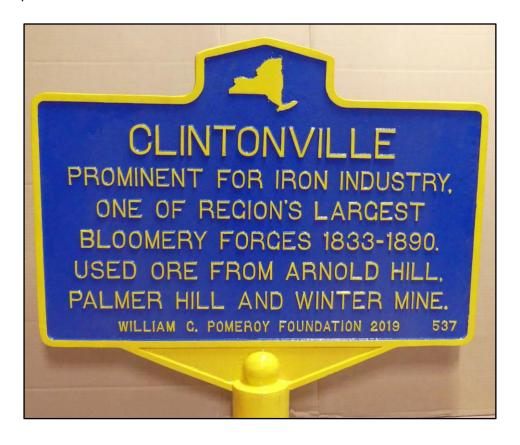
8.Bloomery Forge

39 Lower Road, Clintonville



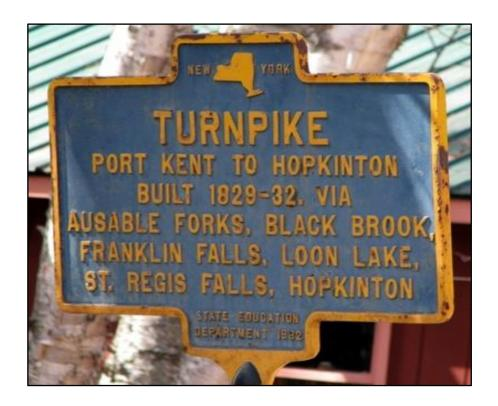
9. Clintonville

1290 Route 9N, Clintonville



10. Turnpike

Route 9N, Clintonville [Erected in 1932, not found in 2018.]



11. Matthew Adgate

Junction State Route 9 & Chasm Road, Ausable Chasm.

